

# Permafrost response to climate change in the Cervinia basin (Matterhorn, Italy)

### U. Morra di Cella<sup>1</sup>, P. Pogliotti<sup>1</sup>

<sup>1</sup>ARPA Valle d'Aosta, Italy

"Riederalp 2016 Cryosphere Workshop, from process understanding to impacts and adaptation" March 15-19, 2016 Riederalp (CH)

(日) (日) (日) (日) (日)

Overview Monitoring activities

# Outline for section 1

### Study Area

#### Overview

Monitoring activities

#### Monitoring results

- Rock Glacier Gran Sometta
- Slope Cime Bianche
- Rock Walls Matterhorn

### 3 Conclusions



< ∃⇒

-

3

Overview Monitoring activities

# The cervinia basin: view from Matterhorn



Overview Monitoring activities

# The cervinia basin: human activities



U. Morra di Cella

Permafrost response to climate change in the Cervinia basin

Overview Monitoring activities

# The cervinia basin: human activities




U. Morra di Cella

Permafrost response to climate change in the Cervinia basin

Overview Monitoring activities

# The cervinia basin: potential permafrost distribution



Overview Monitoring activities

# The cervinia basin: climate and topography

#### Climate

- MAAT:-3.2C
- Prec:1200 mm/y

#### Morphology

- Moraines
- Rock Glaciers
- Gelifluction Lobes
- High-elevation plateau
- Steep Rock walls

#### Topography

- Elev: 2000-4478
- Slope: all
- Aspect: all





Overview Monitoring activities

# Outline for section 1



- Overview
- Monitoring activities

#### Monitoring results

- Rock Glacier Gran Sometta
- Slope Cime Bianche
- Rock Walls Matterhorn

### 3 Conclusions



-

3

Overview Monitoring activities

#### Permafrost problems

- Rock glaciers creep
- PF warming trend
- Rock walls temp.

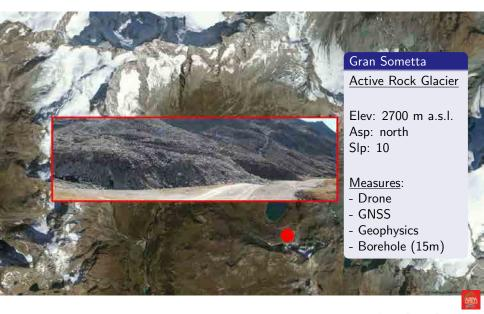
#### Strategy

100


- Long-term monitoring
- Detect CC signals
- Useful measures to admin.
- Cover the range of PF problems



Overview Monitoring activities



Overview Monitoring activities



Study Area Conclusions

Monitoring activities



-

Rock Glacier - Gran Sometta Slope - Cime Bianche Rock Walls - Matterhorn

# Outline for section 2

#### Study Area

- Overview
- Monitoring activities

#### 2 Monitoring results

- Rock Glacier Gran Sometta
- Slope Cime Bianche
- Rock Walls Matterhorn

### 3 Conclusions

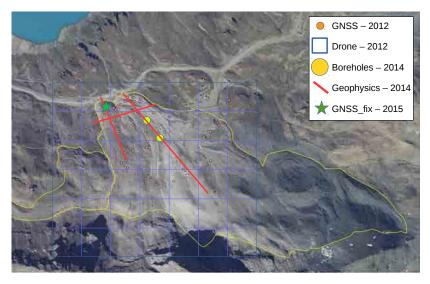


-

-

э

Rock Glacier - Gran Sometta Slope - Cime Bianche Rock Walls - Matterhorn





э

<ロ> <四> <四> <日> <日> <日</p>

Rock Glacier - Gran Sometta Slope - Cime Bianche Rock Walls - Matterhorn

### Drone intro






2

・ロト ・回ト ・ヨト ・ヨト

Rock Glacier - Gran Sometta Slope - Cime Bianche Rock Walls - Matterhorn


# Drone intro - 2012/10





Rock Glacier - Gran Sometta Slope - Cime Bianche Rock Walls - Matterhorn

# Drone intro - 2014/10






U. Morra di Cella Permafrost response to climate change in the Cervinia basin

Rock Glacier - Gran Sometta Slope - Cime Bianche Rock Walls - Matterhorn


# Drone intro - 2015/07





Rock Glacier - Gran Sometta Slope - Cime Bianche Rock Walls - Matterhorn


# Drone intro - 2015/08





Rock Glacier - Gran Sometta Slope - Cime Bianche Rock Walls - Matterhorn

### Drone Surface Velocities



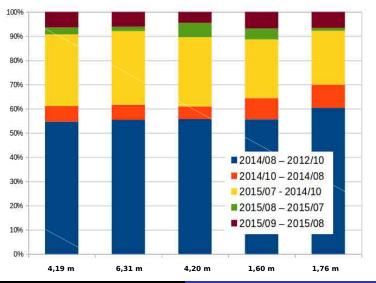


æ

U. Morra di Cella Permafrost response to climate change in the Cervinia basin

Rock Glacier - Gran Sometta Slope - Cime Bianche Rock Walls - Matterhorn

### Drone Surface Velocities





э

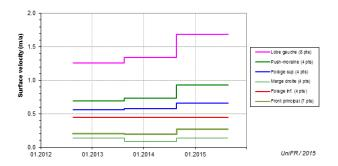
U. Morra di Cella

Permafrost response to climate change in the Cervinia basin

Rock Glacier - Gran Sometta Slope - Cime Bianche Rock Walls - Matterhorn

# GNSS velocities (by Uni.Fribourg)





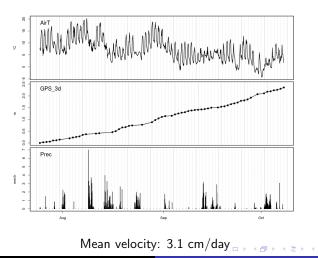


æ

Rock Glacier - Gran Sometta Slope - Cime Bianche Rock Walls - Matterhorn

# Continuous GPS records

75 days






æ

U. Morra di Cella

Rock Glacier - Gran Sometta Slope - Cime Bianche Rock Walls - Matterhorn



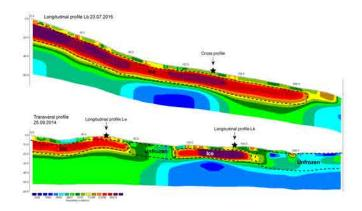


э

<ロ> <四> <四> <日> <日> <日</p>

Rock Glacier - Gran Sometta Slope - Cime Bianche Rock Walls - Matterhorn

# Geophysics - Left Lobe (by Uni.Fribourg)



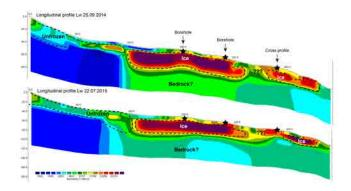


3

-

Rock Glacier - Gran Sometta Slope - Cime Bianche Rock Walls - Matterhorn

# Geophysics - White Lobe (by Uni.Fribourg)






A 10

-

3

Rock Glacier - Gran Sometta Slope - Cime Bianche Rock Walls - Matterhorn

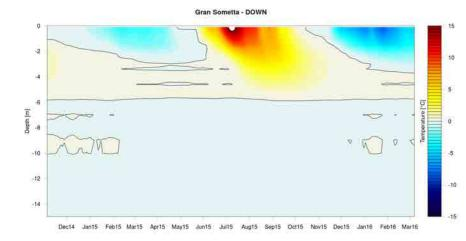
### Borehole Temperatures - White Lobe



U. Morra di Cella Permafrost response to climate change in the Cervinia basin

Rock Glacier - Gran Sometta Slope - Cime Bianche Rock Walls - Matterhorn

### Borehole Temperatures - White Lobe



Rock Glacier - Gran Sometta Slope - Cime Bianche Rock Walls - Matterhorn

# Gran Sometta

#### Conclusions

- The survey is producing useful data to quantify the creep velocity of the rock glaciers and its variation over time.
- The acceleration observed during the hot summer of 2015 suggest that this landform is highly unstable and reacts fastly to external forcing. Thus attention must be kept high.
- Nevertheless, the low slope angle should not allow the triggering of sudden dangerous phenomena.



Rock Glacier - Gran Sometta Slope - Cime Bianche Rock Walls - Matterhorn

# Outline for section 2

#### Study Area

- Overview
- Monitoring activities

#### 2 Monitoring results

- Rock Glacier Gran Sometta
- Slope Cime Bianche
- Rock Walls Matterhorn

### 3 Conclusions



-

-

э

Rock Glacier - Gran Sometta Slope - Cime Bianche Rock Walls - Matterhorn

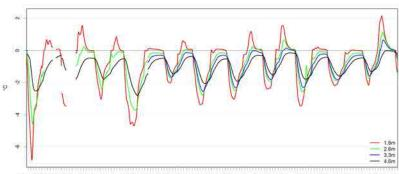
# Cime Bianche monitoring site (3100 m)





Rock Glacier - Gran Sometta Slope - Cime Bianche Rock Walls - Matterhorn

### Borehole SH (from 0 to 6 meters)



Cime Blanche - SH

Feb05 Sep05 Apr06 Nov06 Jun07 Jan08 Aug08 Mar09 Oct09 May10 Dec10 Jul11 Feb12 Sep12 Apr13 Nov13 Jun14 Jan15 Aug15 Mar16

'time



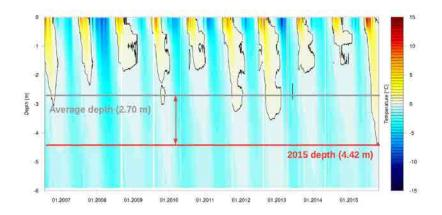
▲ 同 ▶ → 三 ▶

-∢ ≣ →

3

Rock Glacier - Gran Sometta Slope - Cime Bianche Rock Walls - Matterhorn

### Borehole SH (from 0 to 6 meters)

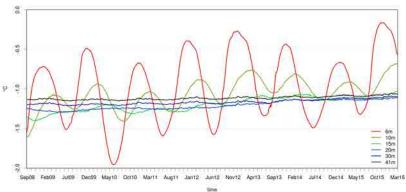




э

Rock Glacier - Gran Sometta Slope - Cime Bianche Rock Walls - Matterhorn

### Borehole DP (from 6 to 40 meters)



Cime Blanche - DP

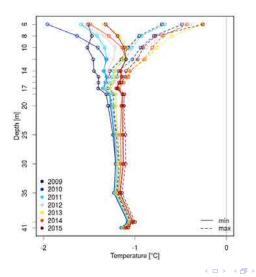
æ

< 17 >

∃ → (4 )∃

Rock Glacier - Gran Sometta Slope - Cime Bianche Rock Walls - Matterhorn

### Borehole DP (from 6 to 40 meters)



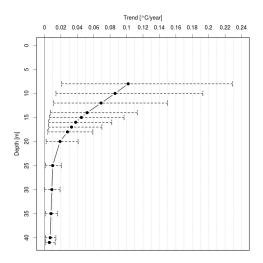


æ

-

Rock Glacier - Gran Sometta Slope - Cime Bianche Rock Walls - Matterhorn

### Borehole DP (from 6 to 40 meters)





æ

< 17 ▶

∃ ► < ∃ ►</p>

Rock Glacier - Gran Sometta Slope - Cime Bianche Rock Walls - Matterhorn

# **Cime Bianche**

#### Conclusions

- The permafrost at Cime Bianche is degrading at significative rates below 8 meters.
- Warming trend decrease with depth then seems that heat comes from the top to the bottom of permafrost table
- If trend are confirmed to be real, after a re-calibration experiment planned for next summer, permafrost may retreat below 8/10m during the next 10 years.
- It is reasonable to assume that what we observe at Cime Bianche is happening at regional scale on the southern side of the Alps.



Rock Glacier - Gran Sometta Slope - Cime Bianche Rock Walls - Matterhorn

# Outline for section 2

#### Study Area

- Overview
- Monitoring activities

#### 2 Monitoring results

- Rock Glacier Gran Sometta
- Slope Cime Bianche
- Rock Walls Matterhorn

### 3 Conclusions



3

< E

-

Rock Glacier - Gran Sometta Slope - Cime Bianche Rock Walls - Matterhorn

# Capanna Carrel monitoring site (3800 m)



U. Morra di Cella

Permafrost response to climate change in the Cervinia basin

Rock Glacier - Gran Sometta Slope - Cime Bianche Rock Walls - Matterhorn

### Matterhorn Summit monitoring site (4450 m)





æ

U. Morra di Cella Permafrost response to climate change in the Cervinia basin

Rock Glacier - Gran Sometta Slope - Cime Bianche Rock Walls - Matterhorn

# GST monthly mean anomaly of 2015



Deviation from reference monthly mean - VCN

Deviation from reference monthly mean - VCS



#### Deviation from reference monthly mean - CCW



Deviation from reference monthly mean - CCS





э

U. Morra di Cella Permafrost response to climate change in the Cervinia basin

Rock Glacier - Gran Sometta Slope - Cime Bianche Rock Walls - Matterhorn

# Matterhorn - GST

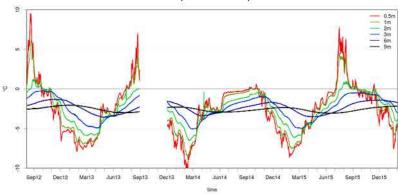
#### Conclusions

- The GST are relatively simple measures that, given an observation base of some years, can provide useful indications on the real-time status of rockwall thermal regime.
- If the GST loggers are equipped with GPRS module for the daily data transmission, they may be used as support for decision making by the administrators.
- What we observed in 2015 on the logger CCW suggest that during heatwaves the altitudinal limit of the 0C isotherm on cold faces can rise significantly leading to critical situations for stability. This is exactly what have been observed during summer 2015 in the Mont Blanc massif by Ravanel: an increase in the elevation of rockfall trigger zone on cold faces.



Rock Glacier - Gran Sometta Slope - Cime Bianche Rock Walls - Matterhorn

### Deep Boreholes (10m) and ALT




Capanna Carrel - CCS10up



-

Rock Glacier - Gran Sometta Slope - Cime Bianche Rock Walls - Matterhorn

# Deep Boreholes (10m) and ALT



Capanna Carrel - CCS10up

2012,2.5m 2013,2.0m 2014,1.0m 2015,2.4m

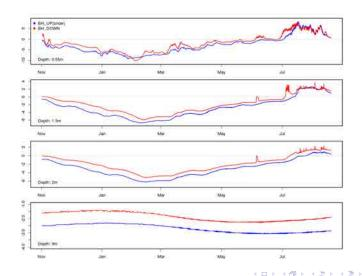


æ

э

Rock Glacier - Gran Sometta Slope - Cime Bianche Rock Walls - Matterhorn

### Effect of thin and persistent snow cover





æ

U. Morra di Cella Permafrost response to climate change in the Cervinia basin

Rock Glacier - Gran Sometta Slope - Cime Bianche Rock Walls - Matterhorn

### Matterhorn - Boreholes

#### Conclusions

- The experiment started in 2011 to explore the super-cooling effect of snow cover in steep rock walls is starting to show encouraging results.
- The instrumentation of the two boreholes on the west face will allow to quantify this effect also on a cold face.
- This findings have strong implications for the comprehension of permafrost distribution in steep rock walls as well as for modeling deep temperatures.



# Thanks for your attention!!

#### Bibliography

- Pogliotti, Guglielmin, Cremonese, Morra di Cella, Filippa, Pellet, Hauck (2015). Warming permafrost and active layer variability at Cime Bianche, Western European Alps. The Cryosphere, 9(2), 647-661.

- Dall'Asta, Delaloye, Diotri, Forlani, Fornari, Morra di Cella, Pogliotti, Santise (2015). Use of UAS in a High Mountain Landscape: the Case of Gran Sommetta Rock Glacier (AO). The International Archives of Photogrammetry, Remote Sensing and Spatial Information Sciences, 40(3), 391.



A 32 b